





Beginning with Habitat (BwH)

equips Maine communities, landowners, and conservation partners with tools to protect, restore, and connect important habitats and ecosystems in a changing

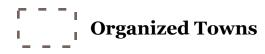
> climate. www.beginningwithhabitat.org

Habitat Connectivity Conserved Lands, Undeveloped Habitat Blocks & Habitat Connectors

Springfield

This map is nonregulatory and is intended for planning purposes only





Unorganized Towns

Habitat Connectors*

Likely Road Crossing Areas

Maine Stream Habitat Viewer Crossings Barrier

Potential Barrier

No Barrier

Habitat Blocks

Acres

o-500 Acres

500 + Acres

Focus Areas

Focus Areas of Statewide Ecological Significance

Conserved Lands


Fee and Easement Conservation Land

*Represented habitat connections identified through computer modeling highlight locations where quality habitat is likely to occur on both sides of a given road between undeveloped habitat blocks greater than 100 acres and between higher value wetlands. These representations are approximate and have not been field verified.

Data Sources

TOWNSHIP BOUNDARIES ME Office of GIS (2021) CCAP NOAA impervious land cover (2022) HYDROLOGY US Geological Survey (2016) CONSERVED LANDS ME Dept of Ag., Cons., and For., Land Use Planning Comm'n, ME Dep. of Inland Fisheries and Wildlife (2024) UNDEVELOPED HABITAT BLOCKS Beginning with Habitat (2020) FOCUS AREAS & HABITAT CONNECTORS Beginning with Habitat (2023) MAINE STREAM HABITAT VIEWER CROSSINGS ME Dep. of Inland Fisheries and Wildlife (2022)

















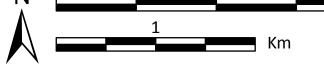


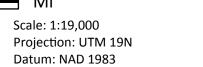












Supported in part by Maine Outdoor
Heritage Fund lottery ticket sales

Maine Outdoor
Fisheries & Wildlife
October 2024